



Cat. No. 4331-25CM

New Standard

ABBOT ST. DOR.

2 STONE BOUNDS Tied in

Note Book 1271 P. 82

Abbot St.

- B-767 Pg. 100 1925 E.L.M.
Line N.E. cor. of Blue Hill Ave. ✓
- B-730 Pg. 44-45 1919 E.L.M. ✓
Stked. out N. Side B. Hl. Av. to P.C.
- B-727 Pg. 108 1919 J.H.B.
Line S.W. cor. of Harvard St. ✓

Abbot St.

B-702 Pg. 8 1916 Semple ✓
Catch Basin's near Harvard St.

B-649 Pg. 112 1912 Semple ✓
Line for curb No14

B-613 Pg. 52 - 75-128 1908 Semple
Line N.E. corner of Harvard St. for
H.H. Moses. ✓



Abbot St.

B-613	Pg.75-128	1908	Semple
	Line for curb No. 24		✓
B-603	Pg.146	1907	Semple
	Line for curb No. 10,12		✓
B-587	Pg. 92	1906	Semple
	Line for curb S. side at curve.		✓



159
LEV. OK
527

92
13-15

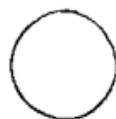
Abbott St.
" "

Harvard to Bluehill &
Survey per L. O. Jones 1880



Abbot St.

B-578	Pg. 64-68	1905	Semple.	✓
	Location of monuments.			
B.567	Pg. 128	1904	Semple	✓
	Line for C.H. Lindsey.			
B-542	Pg. 64	1902	Semple	
	Line for edgestone. No. 25			✓



Abbot St.

- B-527 Pg. 13-15 1880 Jones
Survey for laying out (Levels) ✓
- B-479 Pg. 122 1898 Semple
Line for edgestone No. 22 ✓
- B-470 Pg. 40-42 1898 E.L.M.
Line for survey Vaughan St.; Harvard St.
to bend. ✓



Abbot St.

- CCLXXII Pg. 70 1885 Semple
Cor. of Harvard St. line for Newhall ✓
- CCXXI Pg. 49-52 1875 Brown ✓
Offsets to centre line
- CCXXI Pg. 148-149 1876 Brown
Base lines of traverse for line of
Wales St. ✓



Adair St.

B-756 Pg. 56-57

1923

Survey for laying out. Ellington to
Erie St.



ADAMS ST.

DOR.

S.B. Pt.

Blk. 1211/
10-117

Ashmont to Park St.

ADAMS ST. DOR B1069 P108-109

@ FELLSWAY

STK. WIDENING

1965

J. GILMORE

Adams St. & Gallivan Blvd.

Dor.

Locating B.B. of S. mon. in Island

BK. 1064
39

ADAMIS ST. DOR

B 1164 P 27-37

SPECIFIC REPAIR & CUTBACKS FOR
CH. 90

1971

J. GILMORE

~~1971~~



Adams ST DAR

998 - 5053

Chelmsford ST to Pineas
fine repairs near

a Griller

Adams St., Dor.

B1000

Ashmont to Cedar Grove

pg 56

proposed cor. cutbacks



ADAMS ST.

B-932 pg. 130-131

DOR. AVE. (SURVEY)

B-932 pg. 18-19

OAKTON AVE. (SURVEY)



Adams St (Dor)

1169
82

Junction Wash St & Dorch Ave
Pierce Sq

Tranquil Isles

Brewer



Adams St.

2196

2197

Line Established by [unclear]
(Field's Corner)

7/27

C

ADAMS ST

DOR

MARKING ST LINE

NB 1273

STONE BOUNDS

20-54

From Gallivan BLVD. to DORCHESTER AVE
WASHINGTON ST.



B-860 ADAMS ST 1938

108. Cor. Victory Rd. Harris School lot. Wall located.

B-869 = 19⁴ At Westglow St. Line notes E. 8175

7.7 East side, King St. to beyond Rosemont St. Line

B-874 = 73 At Nahant St. Corners staked out.

B-880 : 5-8 Survey School Lot, Cor. Victory Rd.

B-883 = 75 Old Sch. Lot. near Milton St. (bounded)

B-848 - Adams St at Centre St. survey

Adams St.

B-847 Pg. 5 ✓ 1934 J.H.B.

C.B. opp. Dor. Pk. staked out. ✓

B-847 Pg. 42 ✓ 1935 J.H.B.

Gibson St. to Parkman St. Ext. ✓

B-849 Pg. 83 W.E.H. ✓

Loc. of mont. at Hillside and Adams St.

B 855 Pg 83 Line Notes At Milton Ave St.

B 855 Pg 94 Notes Survey of Ginitia St.



Adams St.

- B-834 Pg. 17-19 1933 Moulton ✓
Wash. St. at S.E. cor. Lower Mills
Survey line for relocation Wash. St.
- B-834 Pg. 100-109 1934 Moulton ✓
Pts. for const. Gallivan Blvd.-Pierce St.
- B-847 Pg. 4 1934 J.H.B. ✓
C.B. marked on curb near Gallivan Blvd

B-818 Adams St. & Chelmsford St.

1 Notes of Line etc., C. J. Elliot, 1931

20-27 Base Line for Survey of Milton St.

28 Base Line for Survey of Saranac St.

54 At Delmont St. Notes etc.



Adams St.

- B-831 Pg. 46-49 1932 J.H.B. ✓
Line for Cedar Grove Cemetery.
- B-805 Pg. 128-129 1932 E.L.M. ✓
Line for fence Nly. side W. of Butler St.
- B-805 Pg. 66 1930 E.L.M. ✓
Line for No. 664.
- 

Adams St.

- B-779 Pg. 154 1929 E.L.M. ✓
Line for building S.W. cor. Medway St.
- B-767 Pg. 67 1924 E.L.M. ✓
Line for survey of Chelmsford St.
- B-767 Pg. 124-125 1925 J.H.B. ✓
N. and S. line Mary Hemingway Playground

170-80 Adams ST.

Connect bet Mons. Minot to Oak Ave



170 ⁷³/₇₄

Adams St.

Prop lines Oak Ave



169-51

Adams St

25' line Ashmont to Minot



162-67 Adams St

Triang To Meeting House Hill

52.83

132-145 Adams St

base line meas.



34.114

132-127-153 Adams St

Survey Dor Ave to Boudoin St.



113 15 Adams St.
at Templeton St.



Adams St.

- B-767 Pg. 136 1925 E.L.M.
Line for fence S.W. cor. Ashmont St. ✓
- B-767 Pg. 137 1925 E.L.M.
E. side of Chelmsford to Delmont St. ✓
cor. staked for const.
- B-767 Pg. 147 1925 E.L.M.
Line for walking steps No. 685. ✓



Adams St.

- B-767 Pg. 29 1924 E.L.M.
S.W. cor. Granite Ave. Sta. Located
prop. widening.
- B-767 Pg. 34 1924 E.L.M.
Reloc. Granite Ave. B.ofS. mont. E.S.
- B-756 Pg. 87 1924
Meas. for widening Dor. Ave. to Park ST.
East Side.

Adams St.

B-756 Pg. 104-138

1924

Pts. for Engrs. and line of streets ✓

Cor. Minot & Cor W. Moreland

B- 748 Pg. 128

1923 E.L. M. ✓

Mont. located S.W. cor. Dor. Ave. (Fields Cor ✓

B-748 Pg. 104-105

1923 E.L.M. ✓

Line connected Dickens to Lincoln sts.

Adams St.

- B-748 Pg. 115 1923 E.L.M.
Line for fence No. 1147-1173 ✓
- B-748 Pg. 66 1922 E.L.M.
Line for walk No. 87. ✓
- B-748 Pg. 90-91 1923 E.L.M.
Rear line staked out, Mary Heming. Plyg. ✓



Adams St.

B- 748 Pg. 3 1921 J.H.B.

S.W. cor. Dor. Ave. Fields Cor.
widening staked out. ✓

B-748 Pg. 4 1921 J.H.B.

S.W. cor. Arcadia St. Located. ✓

B-740 Pg. 148 1922 J.H.B.

Cor. Minot St. Line notes.



Adams St.

B-730 Pg. 69 1919 E.L.M. ✓
N.W. cor. Center St. Line for building

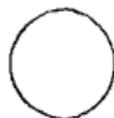
B-730 Pg. 76 1919 E.L.M. ✓
Playground opp. Lonsdale St. Loc. @ Ely. lin

B- 730 Pg. 84 1920 E.L.M. ✓
S.W. cor. Lincoln St. line for curb.



Adams St.

- B-727 Pg. 30-31 1918 J.H.B.
Robinson St. line for school wall. ✓
- B-705 Pg. 95 1917 J.H.B.
S.W. cor. of Ashmont St. Mont. tied in. ✓
- B-705 Pg. 108 1918 J.H.B.
Cor. of Elmdale Cir. Ir. fencepost Loc. ✓

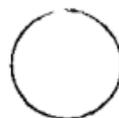


Adams St.

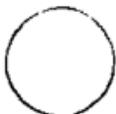
- B-705 Pg. 122 1918 E.H.B.
E. cor. Dor. Ave. Curb cir. staked out.
- B-705 Pg. 96 1917 J.H.B.
King Sq. to Dix St. offsets to 2' line
- B-705 Pg. 107 1917 J.H.B.
Cor. of Rozella St. line pts. located.

Adams St.

- B-705 Pg. 94 1917 J.H.B.
Cor. of Dix St. mont. tied in. ✓
- B-705 Pg. 70 1917 J.H.B.
King to Rosemont St. line for engr. ✓
- B-705 Pg. 82-87 1917 J.H.B.
King to Ashmont St. line for engr. ✓



Adams St.

- B-705 Pg. 90-93 1917 J.H.B.
King Sq. to King St. line for engr. ✓
- B-705 Pg. 41 1917 J.H.B.
Lincoln St. line of both sts. ✓
- B-705 Pg. 46-51 1917 H.H.B.
Codman to Richmond St. W. side. ✓
line for engr.
- 

Adams St.

B-705 Pg. 78 1917 J.H.B.

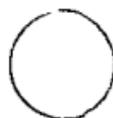
Catch Bs. marked on curb. ✓

B-702 Pg. 90 1916 Semple

Catch Bas. located cor. Elmdale St. ✓

B-702 Pg. 124-125 1916 J.H.B.

Cor. Elmdale line for curb. ✓



Adams St.

B-702 Pg. 24

1916 Semple

Line & grade for curb opp. M. Heming Sch.

B- 702 Pg. 31

1916 Semple

Line notes Elmdale St.

B- 702 Pg. 82

1916 Semple

Center to Dix St. line.

Adams St.

- B-693 Pg. 98 1915 Semple
Leonard to Dickens St. pts. for const. ✓
- B-693 Pg. 118-120 1915 Semple
Line for Cemetery at Cedar Grove ✓
- B-693 Pg. 145 1916 Semple
Loc. of new line Elmdale St. ✓

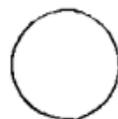
Adams St.

- B-693 Pg. 9 1915 Semple
Rosella to King St. line notes ✓
- B-693 Pg. 32 1915 Semple
Jct. Nep. Ave line No. 360-366 ✓
- B-693 Pg. 38 1915 Semple
Minot to Gasometer, line for Hagopian ✓



Adams St.

- B-687 Pg. 9-10-98 1915 Semple
Cor. of Marsh St. line for curbing ✓
- B-687 Pg. 140 1915 Semple ✓
Cor. Templeton St. line for E.J. Lovis Jr.
- B-671 Pg. 22-23 1914 Semple
Dor. Ave to Medway St. Loc. of curb. ✓



Adams St.

B-670 Pg. 2 1913 Semple

Dor. Ave line *at L. Mills* ✓

B-670 Pg. 70 1914 Semple

Ashmont to Beaumont St. Loc. of Basins ✓

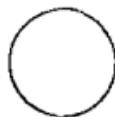
B-664 Pg. 84 1913 Semple

Cor. of Wrentham St. Line for engrg. ✓



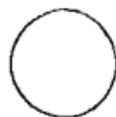
Adams St.

- B-660 Pg. 108-109 1912 J.H.B.
At. Codman St. meas. of Parks for
Public Grounds Dept. ✓
- B-649 Pg. 68 1912 Semple
N.E. cor. Minot St. line for building ✓
- B-649 Pg. 109 1912 Semple ✓
N.W. cor. Center St. Loc. of Tan.Spike.



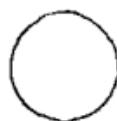
Adams St.

- B-649 Pg. 4 1911 Semple
E. side S. of Dickens St. Line, McDermott ✓
- B-649 Pg. 34 1911 Semple
Ashmont St. Line notes ✓
- B-643 Pg 56 1911 Semple
S.W. cor. of Gibson St. Line new cor. ✓



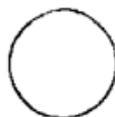
Adams St.

- B-643 Pg. 144 1911 Semple
S.W. cor. Arcadia St. Line for curb ✓
- B-643 Pg. 149 1911 Semple
Minot St. Base lines connected ✓
- B-639 Pg. 43-45 1911 Semple
S.W. cor. of Minot St. line for Sewer D. ✓



Adams St.

- B-639 Pg. 59 1911 Semple
W. side near Parkman St. Building line ✓
- B-632 Pg. 52,53,65 1915 E.L.M.
Lincoln to Park Sts. Survey ✓
- E-632 Pg 97 1917 E.L.M. ✓
Arcadia to Robinson Sts. Line for Tel Co ✓



Adams St.

B-620 Pg. 130 1909 Semple

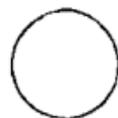
Parkman St. line for catch-basin ✓

B-620 Pg. 48 1909 Semple

W. side Fox to Ellet St. line for
resetting curb. ✓

B-620 Pg. 52 1909 Semple

Line for curb. No. 1203 ✓



Adams St.

- B-613 Pg. 8 1908 Semple ✓
S.E. cor. Leonard St. Line for O'Hearn
- B-613 Pg. 122-125 1908 Semple ✓
Fields Cor. to Meet H. H. Loc. of mons
- B-609 Pg. 33 1908 Semple ✓
Jct. Dor. Ave. & Feilds Cor. line for
B. Clapp



Adams St.

- E-609 Pg 111-128 1908 Semple
S.E. cor. Minot St. line for Edgestone ✓
- E-609 Pg 6 1908 Semple ✓
Jct. Neponset Ave. line for R.T. Souther
- B-609 Pg. 34 1908 Semple
N.E. Cor. Dor. Ave. M.L. Mills Line on
W. Baker Est. ✓

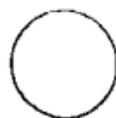


Adams St.

- B-609 Pg. 43 1908 Semple
Line for building.S.W. cor. Dix St. ✓
- B-604 Pg. 22 1907 J.H.B. ✓
Near Ferderika St. Line for catch basin
- B-604 Pg. 145-146 1907 Semple
Lincoln to Dickens St. line for Currey
survey for plan. ✓

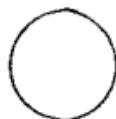
Adams St.

- B-604 Pg. 20 1907 J.H.B. ✓
Near Minot St. line for catch basin
- B-604 Pg. 21 1907 J.H.B. ✓
Nr. Granville St. Line for catch basin.
- B-604 Pg. 1-3 1907 J.H.B. ✓
Nr. East St. Meas. of buildings.



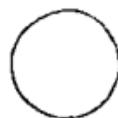
Adams St.

- B-604 Pg. 19 1907 Semple ✓
Nr. Milton St. line for catch basin.
- B-603 Pg. 23 1907 Semple ✓
At S. ~~B~~. R.R. line for R.R. Engs.
- B-603 Pg. 52 1907 Semple ✓
S.W. cor. Butler St. line for F.W. Watson



Adams St.

- B-603 Pg. 30 1907 Semple
Line for Rankin. *S.W. Cor. King St.* ✓
- B-594 Pg. 129 1906 Semple
King to Rozella Sts. line for edgestone ✓
- B-594 Pg. 148 1906 Semple
Loc. pf new Minet St. Cor. ✓



Adams St.

- B-594 Pg. 130-140 1906 Semple
Adams St. opp. Lincoln St. Line for Mullane ✓
- B-587 Pg. 69 1906 Semple
N.W. cor. Robinson St. Loc. of St. line. ✓
- B-587 Pg. 127 1906 Semple
King to Rozella Sts. Line for wall on Sch. I ✓



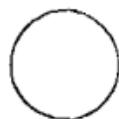
Adams St.

- B-583 Pg. 110 1906 Semple
Gibson to Parkman St. Base L. connected. ✓
- B-583 Pg. 16 1905 Semple ✓
At Percival St. Loc. of pts for mon'ts
- B-583 Pg. 108 1905 Semple
Nly. cor. Dor. Av. Fields Cor. Line on
Robinson Est. ✓



Adams St.

- B-533 Pg. 123&126 1906 Sempole ✓
Sly. cor. Dor. Av. Fields Cor. Line f. Devi
- B-578 Pg. 1 1905 Sempole ✓
Ellet to Leedsville Sts. Notes of line
- B-578 Pg. 8,10,12,15 1905 Sempole ✓
Ashmont to Minot Sts. Line

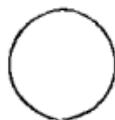


Adams St.

- B-578 Pg. 6 1905 Semple
Juct. of Wash. St. & Nep River, Bound'ry L.
- B-567 Pg. 39 1904 Semple
Lonsdale St. Meas. to correct lines
- B-567 Pg. 112-113 1904 Semple
Gibson to ~~Darke~~man St. Line forc, F. Baxter

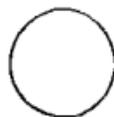
Adams St. ✓

- B-567 Pg. 105 1904 Semple
- Adams St. No. 1158-1162 Line for edgestone ✓
- B-567 Pg. 12-13 1904 Semple
- No. 1118 Line for Cornelia Dexter ✓
- B-567 Pg. 19-21 1904 Semple
- Nr. Butler St. Line for catch basins!



Adams St.

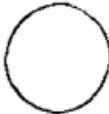
- B-562 Pg. 88 1904 Semple
S.E. cor. Park St. Line for C.F. Baxter ✓
- B-562 Pg. 156 1904 Semple
N.E. cor. King St. Line for edgestone ✓
- B-562 Pg. 90 1904 Semple ✓
Nr. Park St. Line for F.A. Foster



Adams St.

- B-562 Pg. 2 1903 Semple
At Minot St. Line for catch basin ✓
- B-562 Pg. 36 1903 Semple
At. W. Moreland St. Line for catch basin ✓
- B-552 Pg. 67 1903 Semple
At Minot St. Loc. of track ✓
- 

Adams St.

- B-552 Pg. 143 1903 Semple
Nr. Hillsdale St. Line for catch basin
- B-552 Pg. 140 1903 Semple
Fox Av. to Arcadia St. Line for C-basins
- B-547 Pg. 19 1902 Semple
S.W. cor. Bowdoin St. Line located.
- 

Adams St.

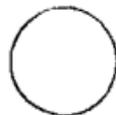
- B-542 Pg. 84 1902 Semple
At. Der. Ave. Line for edgestone ✓
- B-542 Pg. 97-99 1902 Semple ✓
Field's Cor. to M.Ho. Hill, Meas old curb.
- B-542 Pg 62 1902 Semple
W. side Center to Dix, Line for W.Kelly ✓
- 

Adams St.

- B-542 Pg. 71-78 1902 Semple
Field's Cor. to M.Ho.Hill, Line for Edgest.
- B-536 Pg. 47 1901 Semple
Hecla to Lindern S_ts. Line for Mr. Hall
- B-531 Pg. 96-97 1901 Semple
At Choc. Mills at Cedar Gr. L. for C.Basin

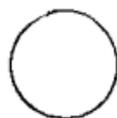
Adams St.

- B-531 Pg. 100-103 1901 Semple
Dor. Ave. to Park St. Loc. of & line for cu.
- B-525 Pg. 131 1900 Semple
S.W. Cor. Arcadia St. Note of line
- B-500 Pg. 63 1899 Semple
Nr. Rozella St. Line for building



Adams St.

- B-500 Pg. 86-87 1899 Semple
At Dor. Park Line for wall ✓
- B-500 Pg. 52 1899 Semple
Line for Edgestone No. 373 ✓
- B-500 Pg. 56-58. 1899 Semple
Nr. Cedar Grove Line for Park wall. ✓

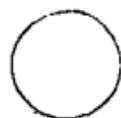


Adams St.

- B-497 Pg. 127 1899 Semple
Park to Gibson Line relocated ✓
- B-497 Pg. 150 1899 Semple
W. side at Center St. Line for Howard Bros. ✓
- B-497 Pg. 116 1899 Semple
Line for edgestone. Nos. 128-136 ✓
- 

Adams St.

- B-491 Pg. 3 1898 Semple ✓
S.W. Cor. Dor Av. Line for B. Clapp
- B- 491 Pg. 48 1898 Semple ✓
N.E. Cor. Park St. Line for building
- B-484 Pg. 66 *Levels ?* 1876 Lucas
Junct. Nep. Ave. Line for M.A. King ✓



Adams St.

- B-479 Pg. 88-90 1898 Semple
Field's Cor. to Park St. Offsets to line
- B-479 Pg. 138 1898 Semple
S.E/ Cor. Park St. Line for Building
- B-479 Pg. 151 1898 Semple
N.E. Cor. Milton St. Line for crossing

Adams St.

- B-477 Pg. 14 (Levels) 1874 Lucas
Cor. Arcadia, City lot. Meas. to Loc. Cor. ✓
- B-478 Pg. 24 1875 Harris
Cor. Park St. Meas. to loc. cor. ✓
- B-476 Pg. 7-8 1874 Lucas
Lincoln to Park St. Reloc. Metcalf's
Base lines ✓
- 

Adams St.

- B-476 Pg. 21-21 (Levels) 1874 Lucas
Park to Dor. Av. Survey. ✓
- B-474 Pg. 47 1897 Semple
W. side of Park St. Line for Park Dept. ✓
- B-474 Pg. 147 1897 Semple
N.E. Cor. King St. Line on School Lot. ✓



Adams St.

- B-470 Pg. 88 1898 Semple
At. Cedar Grove Line for fence on Cemetery
- B-470 Pg. 132 1897 Semple
E. side opp. Arcadia St. Line for Mr. Hayes
- B-470 Pg. 38-39 1898 Moulton
Arcadia St. Meas. of fronts

Adams St.

- B-470 Pg. 40 1898 Moulton
S.W. Cor. Butler St. Line for Dr. Perkins
- B-463 Pg. 134-137 1897 Semple
Park to Parkman St. Line for Pav. Dept.
- ~~B-463~~ Pg. 143 1897 Semple
Nr. Gibson St. Notes furn.d. by J.H. Rice

Adams St.

- B-463 Pg. 139 1897 Semple ✓
N.E. Cor. Park St. Line
- B-463 Pg. 120 1897 Semple ✓
Nr. Gibson St. Loc. of int. of new lines
- B-463 Pg. 122 1897 Semple ✓
Lower Mills, Loc. of curb & C. in Pierce
Sq.

Adams St.

- B-463 Pg. 41 1897 Semple
Cor. King St. School lot staked out.
- B-463 Pg. 94-99 1897 Semple
Bark to Parkman St. Survey for W'dning
- B-455 Pg. 93 1896 Semple
S.E. Cor. King St. Sch. Ho. staked out

Adams St.

- B- 626 Pg. 10-13 1909 Semple
S.W. cor. Minot St. line for walk ✓
- B-626 Pg. 150 1910 Semple
Cor. of Dor. Ave. line for B. Clapp ✓
- B-620 Pg. 126-127 1909 Semple
Minot St. line for Hagopian Bros. ✓



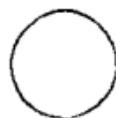
Adams St.

- B-452 Pg. 124 1896 ✓ Sempke
At. Meet. H. Hill Line for edgestone
- B-435 Pg. 36 1896 Sempke
S.E. Cor. Mill St. Loc. Sch. House ✓
- B-435 Pg. 147 ✓ 1896 Sempke
S.W. Cor. Parkman. Line for edgestone



Adams St.

- B-435 Pg. 86-87 1896 Semple
Junct. Nep. Ave. Line for Alexander ✓
- B-434 Pg. 76-78 1895 Semple
Bet. Codman & Granite Ave. Line for curb ✓
- B-434 Pg. 103-105 1895 Semple ✓
From Minot to Granite Av. Line for curb



Adams St.

B-434 Pg. 80-81 1895 Semple

At Granite Ave. Line for curb. ✓ ✓

B-432 Pg. 53 1895 Semple

N.E. Cor. King St. Line for Sch. Lot. ✓

B-432 Pg. 101 1895 Semple

Mill Creek Line for J. McMorrow ✓



m Adams St.

- B-432 Pg. 93 1895 Semple
Cor. Lonsdale St. Line for Pav. Dept. ✓
- B-424 Pg. 74 1894 Semple
S.W. cor. Malvern St. Line for C. Basin
- B-419 Pg. 91&41 1894 Semple
Field's Cor. Line connected with Dor. Av. ✓
offsets

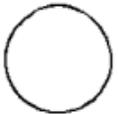


Adams St.

- CCC80 Pg. 120-121 1893 Semple ✓
Park to Parkman St. W. side, Line for curb
- CCC80 Pg. 126 1893 Semple ✓
Cor. Gibson St. Curb cor. staked out
- CCC80 Pg. 115 1893 Semple ✓
Nr. Gibson St. Line for J.J. Merrill

~~CCC80~~ Pg 113

Nr. Butler st Line



Adams St.

CCC80 Pg. 57 1893 Semple

E.Side Ellet St. Line for edgestone

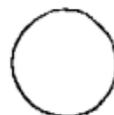
CCC-80 Pg. 97 1893 Semple

Nr. Leeds St. Line for survey

CCC-79 Pg. 78 1893 Semple

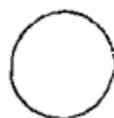
W.side of S. of Gibson St. Line for

Merrill Bros.



Adams St.

- CCC-79 Pg. 128 1893 Semple
E. side cor. of Loud St. L. for Edgestn.
- CCC78 Pg. 1-25 1893 Semple
Minot St. to Dor. Av. Notes for survey
- CCC-78 Pg. 85 1893 Semple
E. to Linden Sts. Meas. of Est. fronts.



Adams St.

CCC-46 Pg. 14 1891 Semple

At Codman St. Loc. of Square ✓

CCC-124 Fgl24 1892 Semple

Wr. Butler St. Survey to fix line ↙

CCC-46 Pg. 41 1892 Semple

S.W. Cor. Gibson St. Line for McMorrow. ↘



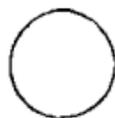
Adams St.

- CCC45 Fg. 85 1891 Semple
Cor. Dor. Av. Loc. of cor. Nly. cor. at
Beild's Cor. ✓
- CCC45 Fg. 124-125 1890 Semple
Cor. Codman St. Survey ✓
- CCC-45 Pg. 66 1890 Semple ✓
Cor. Gibson St. Line of Dor. Brook given



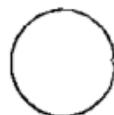
Adams St.

CCC-45	Pg. 67	1891 Semple
	Gibson St. to Howe St.	Offsets to line ✓
CCC-45	Pg. 8-11	1890 Semple
	Nr. Granite Av. Survey	for Park ✓
CCC-45	Pg. 15	1890 Semple
	Cor. King St. Line	✓



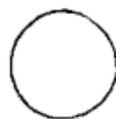
Adams St.

- CCC-44 Pg. 70 1891 Moulton
Jct. Nep. Av. Loc. of watering trough ✓
- CCC-44 Pg. 74-75 1890 Munroe
Survey for laying out of Forest & Milton ✓
- CCC-19 Pg. 80 1889 Semple ✓
Lincoln St to Field's C. Offsets to line



Adams St.

CCC-19	Pg. 147	1889 Semple	
	Nr. Leeds St.	Offsets on E. side	'
CCC-19	Pg. 3-11	1888 Moulton	✓
	Cor. Dickens Ne-r	Field's C. Meas.	Bldg
CCC-19	Pg. 29	1888	✓
	Arcadia St.	Bethany Church	staked out



Adams St.

CCC-18	Pg. 43	1888 Rogers
	Jct. Dor Av. & Field's Block	Cr. Meas. Field's ✓
CCLXXI	Pg. 108	1884 Semple ✓
	At Fredericka & Minot.	Offsets to line
CCLXXI	Pg. 116	1884 Greene
	Nr. Butler St.	Line for McGrath ✓



Adams St.

CCLXXI Pg; 21

1884 Foster ✓

Nr. Mill St. Meas. Buildings

CCCLXXL Pg; 67-68

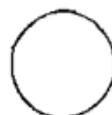
1884 Semple ✓

Nr. Butler St. Meas. Buildings

CCLIX Pg. 58

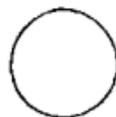
1884 Semple ✓

Nr. Cedar Grove Line for fence on Sch. St



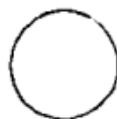
Adams St.

- CCLIX Pg. 114 1885 Semple
Field's C. Godfrey Est. L. for Edgestones
- CCLIX Pg. 116-119 1885 Semple
Br. Cedar Grove Codman St. to R.R. Survey
for prop. widening
- CCLVIII Pg. 26-32 1883 Baxter
Dor. Av. to Butler St. Offsets to Line



Adams St.

- CCLVIII Pg. 114 1883 Baxter
Jct. Dor. Av. & Field's C. W'D'ing on
Godfrey
- CCLVI Pg. 46-48 1883 Foster ✓
Field's C. to Gibson St. Meas. B'l'd'gs
- CCLVI Pg. 106 1883 Foster ✓
Jct. Dor. Av. & F. Cor. Angles and meas
on Godfrey Est.

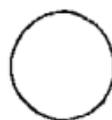


Adams St. CC

- CCXXXIX Pg. 100- 1882 Baxter ✓
45 Ft. Line given P.F. Burke
- CCXXXIX Pg. 142 1882 Baxter ✓
Opp. Butler St. Line for J.H. Bourne ✓
- CCXXXIX Pg. 68-69 1880 Foster ✓
Beaumont & Opp. Minot St. Measurements

Adams St.

- CCXXVII Pg. 2-14 1878 Baxter ✓
King to Ashmont, Survey for widening
- CCXXVII Pg. ~~16-21~~ 1878 Baxter ✓
Line of widening staked out
- CCXXVII Pg. 154 1879 Baxter ✓
Ashmont-King Sts. Loc. of stone Mont's



Adams St.

- CCXXVII Pg. 45 1879 Baxter
Nr. Oak Av. Edgestone circles ✓
- CCXXVII PG. 46-55 1879 Baxter ✓
Ashmont-Minot S⁺s. Widning staked out
- CCXXVII Pg. 26-27 1878 Baxter ✓
Cor. Ashmont St. Wid'ning on Taylor &
Tolman Ests.



Adams St.

CCXXVII Pg. 30-44

1879 Baxter ✓

Ashmont to Marsh Sts. Survey for Wid'ing

CCXXVI Pg. 108

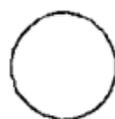
1878 Sanborn ✓

King to Ashmont ST. Change in line of ^{Wid}ing

CCXXVI Pg. 110

1878 Sanborn

King to Ashmont S^t. Loc of Sta. on Base L.



Adams St.

CCXXVI Pg. 84-86

1878 Harris

Gibson-Park St. Line for wall & fence over
Brook. ✓

CCXXVI Pg. 87

1878 Harris

Dor. Av. - ~~Dickens~~ St. Line for fence ✓

CCXXIV Pg. 90-93

1877 Baxter

Center to Gibson St. Stone mont's set ✓



Adams St.

CCXXIV Pg. 94

1877 Baxter

Center to Gibson Sts. Grade for Mont's ✓

CCXXIV Pg. 16-60&72

1877 Baxter

Church to Bowdoin St. Line around Eaton Sq

CCXXIV Pg. 46-49

1877 Baxter

Center-Gibson St. Survey for widn'ing ✓



Adams St.

- CCXXIV Pg. 54-59 1877 Baxter
Center-Gibson Sts. Widn'ing Staked out ✓
CCXXII Pg. 142 1879 Sanborn ✓
Dr. Hawood's. Meas. to Loc. driveway
CCXXII Pg. 144 1879 Sanborn ✓
Ashmont to Oak Av. Loc. of Pts. to set
mon'ts

Adams St.

- CCXXII Pg. 125 1879 Sanborn
Cor. Ashmont St. Angle ✓
- CCXXII Pg. 141 1879 Sanborn ✓
Cor. Ashmont St. W.O.Taylor.Meas to loc.
- CCXXII Pg. 113 1879 Sanborn driveway
Dr1 Hanwood's Est. Loc. of trees ✓



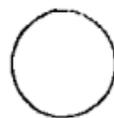
Adams St.

- CCXXII Pg. 124 1879 Sanborn
Nr. Oak Av. Add Meas. to Loc. Base Lines
- CCXX Pg. 4-5 1876 Baxter ✓
Nr. Dickens St. Line used in Dickens St.
survey.
- CCXX Pg. 8-9 1876 Baxter ✓
Church to Bowdoin. Line on Eaton Est.



Adams St.

- CCXX Pg. 64-65 1876 Baxter
Cor. Gibson St. Ch'ch lot, Old WidnIng
staked out.
- CCXIX Pg. 109 1876 Harris
Gibson & Park Sts. Line
- CCXIX Pg. 116-117 1877 Harris
Church-Hancock Sts. Survey of Eaton Sq.



Adams St.

CCXIX Pg. 2-3 1875 Harris

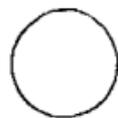
Cor. Park St. Line given ✓

CCXIX Pg. 92-95 1876 Harris

Mill to Nep. Ave. Offsets to line ✓

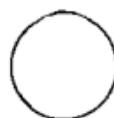
CCXVII Pg. 90-93 1874 Brown

Capt. Eaton's Est. Survey ✓



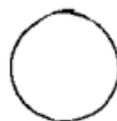
Adams St.

- CCXVII Pg. 151 1875 Brown
Corn Arcadia St. City Bldg. Meas. on
- CCXVII Pg. 118 1875 Brown
Near Milton St. Survey of Int. Sch. Lot.
- CCXVII Pg. 50-54 1874 Brown
Nr. Park St. Survey for line of curb ✓



Adams St.

- CCXVII Pg. 79 1874 Brown ✓
Capt. Eaton's Est. Meas. to Loc. trees
- CCXVII Pg. 9 1874 Brown ✓
Nr. Wrentham St. Survey of estate lines
- CCXVII Pg. 30-31 1874 Brown ✓
Cor. Oak Ave. Survey of estate lines



Adams St.

- CCXIII Pg. 65-88 1871 Metcalf
Granite A^v. to Park. Survey (copied note)
- CCXIII Pg. 95-110 1871 Metcalf ✓
Granite Av. to Wash St. Survey.
- CCVI Pg. 20-26 1871 Metcalf ✓
M. Ho. Hill to Field's Cor. Survey

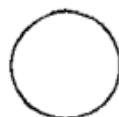


Adams St.

- CCIV Pg. 124-125 1873 Baxter
Cor. Butler St. Line
- CCIV Pg. 16-17 1871 Baxter
Cor. Gibson St. Survey of church lot.
- CCIV Pg. 84 1873 Baxter
Nr. Field's Cor. Prop lot of new Station
S.B.R.R.

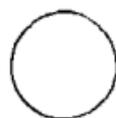
Adams St.

- CCIV Pg. 108-109 1873 Baxter ✓
Cor. Arcadia St. City lot, Survey & Lay. O.
- CCIV Pg. 64 1872 Baxter ✓
Cor. Milton St. Lot bought for Sch. Survey
- CCIV Pg. 64 1872 Baxter ✓
Cor. Milton St. Bldg. Loc. & staked out.



Adams St.

- CCII Pg. 48-49 1870 Hanck ✓
Field's Cor. to Nep Ave. Base Lines
- CCI Pg. 55 1869 Metcalf ✓
Field's Cor. to Dickens St. Survey
- CCI Pg. 80-81 1869 Metcalf ✓
Dickens to Park Sts. Survey copied notes



Adams St.

- CC Pg. 104 1870 Baxter ✓
Cor. East St. Survey
- CC Pg. 114 1870 Baxter ✓
Cor. Bowdoin St. Survey
- CC Pg. 46 1870 Baxter ✓
Cor. Mills St. Survey of Harris Sch. Lot



Adams St.

CC	Pg. 92-95	1870 Baxter
	Church to East St. Survey	✓
CXCVIII	Pg. 146-169	1871 Metcalf
	Granite Ave. to Park St. Survey	✓
CXCVIII	Pg. 224-226	1871 Metcalf
	Locations of--Stations	✓



Adams St.

CXCVIII	Pg. 222	1871 Metcalf
	Nep. Ave. to Park St.	Base lines
CXCVIII	Pg. 98-101	1871 Metcalf
	Codman to Granite Ave.	Survey
CXCVIII	Pg. 102-124	1871 Metcalf
	Codman to Low. Mills	Survey



Adams St.

- CXCVII Pg. 114-121 1871 Metcalf ✓
East St. to Field's Cor. Survey
- CXCV Pg. 132-134 1870 Metcalf ✓
Field's Cor. to Park St. Survey
- XXXVIII Pg. 122-124 1870 Lennon ✓
Cor. Milton. Ent. to Cemetery Survey



Adams St.

XXXVIII	Pg. 80-81	1870	Lennon
	Jct. Dor. Ave. & Wash. St.		Survey
XXXVIII	Pg. 120-121	1870	Lemon
	Cor. Codman St.		Survey



Adams St

Dor

37 51	Line bet King & Ashmont Sts	H. H. Austin	1893
39	Location of BBS MON at MINOT ST.	"	"
51 82	Base Line bet King & Lonsdale Sts	"	1895
51 748-191	" " " " " " Ashmont Sts.	"	1893
51 156-157	Levels bet King & " "	"	"
51 40-47	Location of Houses and property Lines near King St.	"	"
45 60, 94	Survey bet Ashmont & Mill Sts	"	"
45 138	Buildings opp Lonsdale St	"	"

1892

ADANAC TER.

DOR

POINTS FOR BOUNDS

NB 1293 pg 48-51

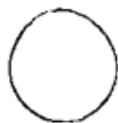
JULY 1977

BOUNDS DRILLED 9-78

G. BARNES

BK 1270/72-73

B-855 ADANAC AVE S.H.B.
110-113 Off Ashmont St. Survey for laying out.



Agawam St

Dor

829-102-113 Survey for Laying Out 1932.

829-103-113 Points for Const. 1932



Agawan St.

B-836 Pg. 84-85

J.H.B.

Train St. Nep. Ave. Staked out, Points
for Construction

B-829 Pg. 102-113

104-112

W.E.Hannan

Survey for Laying Out, Pts, for Const.



AGAWAM ST. (DOR)

TRAIN ST. - NEPONSET. AVE.

BK 1229/58-61

BOUND PTS.

5/21/74

Ainsley St.

- B-547 Pg. 38 1902 Semple
Line for catch basins.
- B-552 Pg. 90 1903 Semple
Fr. Rosemont St. Line for Engineers.
- B-542 Pg. 35 1902 Semple
Line for F. Folsom

B-874-52-55 Survey of



ALABAMA ST.

POK.

Almont St. to Currier St.
X-sections

Blk. 1453 Pg. 38-49

P. Costa Aug. 2001



Alabama St Dor

1453
16-27

Almont St - Currier St

Recon / X sections



ALABAMA ST.

DOR,

B. 972 P. 136.

Profile



Alabama St.

B-730 Pg. 110-111

1920 Moulton

W'ly Cor. Almont St. Curve staked out

B-855 Pg 5258

J.H.B.

Line Notes at Almont St.



1937

B-853 ALABAMA ST.

E.L.M.

78-87+91

Survey of.

B-869: 30-37 Catch basins, From Messinger St.
to Almont St.

106-110 Notes for Survey of Colorado St.

B-880: 94-95 At Almont St. street corners.



B-664, Alban St. Ashmont St to Welles Av.

73. Line for Engrs. Sample 1913.

B-855-33 Cor. Ashmont St. Mont. tied in. J.H.B.



Alban St.

B-664	Pg. 73	1913	Semple
	Ashmont to Welles Ave.	Line for Engrs.	
B-654	Pg. 77	1912	Semple
	At Ashmont St.	Loc. of mont's	✓
B-434	Pg. 91-92	1895	Semple
	Line for Paving Dept.		✓

Alban St.

- B-424 Pg. 141 1894 Semple
Cor. Welles & Talbot Ave. Loc. of Mont's
- CCC-80 Pg. 139 1894 Semple
Cor. Welles & Talbot Av. Cors. stked out
- CCC19 Pg. 42-46 1889 Moulton.
Meas. of buildings.

Alban St.

CCC-18 Pg. 139-141

1889 Semple

Offsets to line.

CCIV Pg. 121

1873 Baxter

Loc. of H.W. Wilson's stakes

687
88

Alban St
Houses.



Albion St.

- B-779 Pg. 32 1926 Moulton
Dudley St. S. Cor. Lines marked ✓
- B-643 Pg. 138 1911 Semple
N.W. Cor. Clifton St. Loc. of Mont's ✓
- B-547 Pg. 138 1902 Semple ✓
S.E. side near Dudley St. Line for Bldg.

B-880:64 From Dudley to Clifton Sts. Monts. tied in.



Albion St.

- CCC-18 Pg. 54 1888 Semple
Cor. Clifton St. Meas. & offsets on
new buildings. ✓
- CCLXXI Pg. 35 1884 Semple
Nr. Dudley St. Meas. of buildings. ✓
- CCXXV Pg. 92-95 1878 Baxter
Line given for setting edgestone & Monts ✓



Albion St.

CCXXII Pg. 59

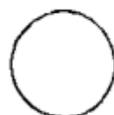
1878 Sanborn

Relocation of base Lines.

CCXI Pg. 44

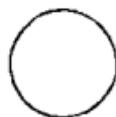
1870 Baxter

Survey



Allbright Court

- B-479 Pg. 21-22 1897 Semple
Annabel St. to Summer St. Boston, Survey
for laying out (not used)
- CCIII Pg. 39-90 1871 Metcalf
Survey-Copied notes
- CXVII Pg. 40-41 1871 Metcalf
Summer St. Place, Survey



Alexander St.

B-740 Pg. 48-52

✓ J.H.B.

At Bird St. Line located

B-702 Pg. 14 & 85

✓ 1916 Semple

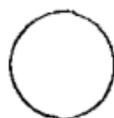
Line & catch basins

B-693 Pg. 100 & 102-97

✓ 1915 Semple

Points for Eng'rs

B-883-143-146 Notes of Lebanon + Orlando Sts. survey



B.7066 Alexander St

Meas fences adj City Lots.



Alexander St.

B-670	Pg. 104	1914	Semple
	Nr. Bird St. Line		✓
B-609	Pg. 101	1908	Semple
	Line for edgestone Nos. 37 to 41		✓
B-604	Pg. 31	1907	Semple
	Dudley St. Cor. located		



Alexander St.

B-594 Pg. 61 1906 Semple ✓

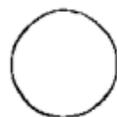
At Dudley St. Line for R.R.

B-506 Pg. 11-12 1899 Semple ✓

Line for engineers

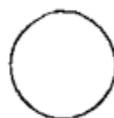
B-506 Pg. 97 1900 Semple ✓

Measurements fronts of buildings



Alexander St.

- B-497 Pg. 43 1898 Semple ✓
Nr. Oleander St. Line for C.F. Monks
- B-463 Pg. 74 1897 Semple ✓
Line for gutters
- B-452 Pg. 20 1896 Semple
Oleander to Baker Pl. Offsts.



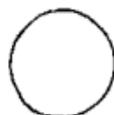
Alexander St.

CCC-80	Pg. 33	1893 Semple	✓
	E. Side	Line for edgestone	
CCC80	Pg. 89	1893 Semple	✓
	W. side	Line for edgestone	
CCC79	Pg. 35	1893 Semple	
	E. side	Opp. Lebanon. Line for William's and Kelly	✓



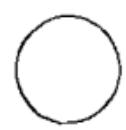
Alexander St.

CCC79	Pg. 97	1893	Semple ✓
	E. side Line for Humphreys		
CCC79	Pg. 133	1893	Semple ✓
	Notes for Street line		
CCC44	Pg. 46-49	1890	Munroe ✓
	Survey for laying out.		



Alexander St.

- CCC20 Pg. 118,121,123 1890 Munroe
Dudley St.-Oleander St. Surv. for Lay, Out
- CCLXXI Pg. 6 1884 Semple
Nr. Dudley St. Meas. buildings
- CCLVI Pg. 57 1883 Foster
Measurements of buildings



ALEXANDER ST. DOR. $\frac{B-1253}{58}$

BIRD ST. - DUDLEY ST.

Points for Construction

ALGER ST. DOR.

DOR. AVE TO DEAD END

RECONSTRUCTION SURVEY

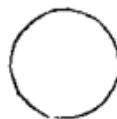
BK 1451 PG 64-69

NOV. 10, 1999

TONY CHIARELLI

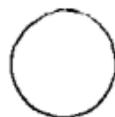
Algonquin St.

- B-693 Pg. 21 1915 Semple
Wash. St. end Line for walk. ✓
- B-660 Pg. 90 1912 J.H.B. ✓
Meas. of Psrk for Public Grounds Dept
- B-552 Pg. 86 1903 Semple ✓
Nr. Chamberlain St. Line for lawn



Algonquin St.

- B-536 Pg. 60-61 1901 Semple
Jct. Bradleee St. Line for edgestone ✓
- B-479 Pg. 30 1897 Semple
S. side at Harvard St. Line for Edgest. ✓
- B-434 Pg. 28 1895 Semple
Nr. Harvard St. Line for curb. ✓



Algonquin St.

- B-434 Pg. 64-65 1895 Semple
Washington St. end. Line for curb. ✓
- B-424 Pg. 93-94 1894 Semple
Line for Paving Dept. ✓
- B-419 Pg. 28-30 1894 Semple
Survey for laying out. ✓



Alicia Road.

- B-823 Pg. 52 Data from Land Court ✓
Pg. 54-57 Data and calculations ✓
Pg. 58-69 Survey for Laying out. ✓
Pg. 70-72 Note relative to street ✓



Alicia Road

- B-822 Pg. 146-148 1932 J.H.B.
Catch Basins and Pts. for cons't. ✓
- B-805 Pg. 82-83 1931 Moulton ✓
Hurlcroft Ave. Sch. House Lot. Stked out
- B-805 Pg. 102 1931 Moulton ✓
Hurlcroft St. Line for school ✓



Alicia Road

B-805 Pg. 130

1932 Moulton

Mercier Av. Measured to check Mr.
Chase's survey



Allbright St. Dor

$\frac{116}{22}$

Line near Columbia Rd.

H. H. Austin 1897



Allerton Road

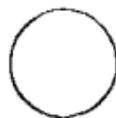
B-615 Pg. 69

1909 J.H.B.

Cor. W. Park St. Line for building

B 818 Pg 50-53

Notes & Survey by G.E. Elliot Sur. 1931



Alley #102

B-511 Pgs. 32-38
75-88

1899 Semple

River St. to Blue Hill Av. Survey for
laying out.



ALLSTATE RD. Dor.
formerly Willow Ct.
Mass Ave - Willow Ct.

N.B. 1080
Survey
N.B. 1094

Bgs. 98

Bgs. 45-47, 50
Aug 1965

ALLSTATE RD

Porchester

9-65

NB 1094

44-57

Detail of Profile

Berches

NB 1080 References

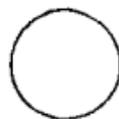
B 44
98-99

Allston St.

B-536 Pg. 138 1901 Semple
Cor. Moultrie St. Line for Catch Basin

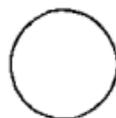
B-531 Pg. 40 1901 Semple ✓
Center to Moultrie.L. for curb on E.side

B-500 Pg. 6 1899 Semple.
W. side at Center St. Line for Edgestone



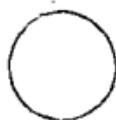
Allston St.

- B-479 Pg. 152 1898 Semple
N.W. Cor. Center St. Line for lawn ✓
- B-434 Pg. 102 1895 Moulton
Cor. Kemwood St. Curb car. staked out. ↙
- B-432 Pg. 74 1895 Semple
Cor. Sharpe St. Line for T.E. Sheehan ✓



Allston St.

- CCC45 Pg. 96 1890 Whitney
E. side Melville Av. to ~~Mather~~ offsets
furnished by--
- CCC43 Pg. 35 1890 Semple
E. side on Center St. Lot staked out
for Mr. Sharp. ✓



Allston St.

CCLVI	Pg. 118	1883 Semple
	Center to Mather St. Line	
CCVI	Pg 69-70	1871 Metcalf
	Survey- copied notes ✓	
CXCVII	Pg. 183-184	1871 Metcalf
	Survey ✓	

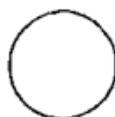


Allston St.

- B-740 Pg. 100-123 1922 H.H./B.
#19 Line and Easterly side line
- B-626 Pg. 91 1910 Semple
Line for edgestone No. 16
- B-615 Pg. 50 1909 Semple
S.E. Cor. Mather St. Line for curb cors.

Allston St.

- | | | | |
|--------|------------------------|------------------|---|
| CCC17 | Pg. 134 | 1888 Semple | ✓ |
| | S.W. cor. Kernwood St. | Line | |
| CCC17 | Pg. 134 | 1888 Semple | ✓ |
| | Mather to Center St. | Line | |
| CCLXXI | Pg. 20 | 1884 Foster | ✓ |
| | Nr. Mather St. | Meas. buildings. | |



1947

G. C. H.

B 889 Almont St.

P. 120 Pts. for constr.



1935

E.L.M.

B-834 ALMONT ST.

141 At #208 Line for edgestone

B-855: 52.59 At #190 Line for walk J.H.B.

B-860: 106-110 Notes for survey of Colorado St. ..

115 At #43 Mont. at T.P. found to be wrong -

B-874: 140-145 Fr. Itasca to Mattapan Sts. C Basins ..

B-880: 92 Fr. Savannah Ave. to Mattapan St. Calc. angles, 1941

and distances to st. corners.

.. 155 - At Mattapan St. Center lines located. 1942



Almont St.

834 Pg. 141

1935 ✓

Line for edgestone #208

B-831 Pg. 15

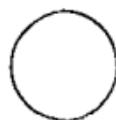
1932 J.H.B.

Line run in connection with Tennis Rd. ✓

B-831 Pg. 21

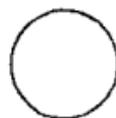
1932 J.H.B.

Angle to L.C. Disk at T.P. ✓



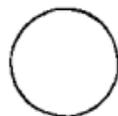
Almont St.

- B-822 Pg. 40-42 1931 ✓
Stked. out Catch B. fr. Orlando-Savanna
- B-805 Pg. 52-53 1930-31 Moulton
Walkhill St. to Mattapan St. Line run to
locate Mattapn St. ✓
- B-805 Pg. 4-5 1929 Moulton
Bet. P.C. & Itaska St. Stked. out edgest



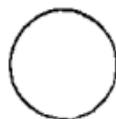
Almont St.

B-779	Pg. 9-10	1926 Moulton
	Bl. Hill Av. to P.C. Line conn.	✓
B-779	Pg. 70	1927 Moulton
	Northerly side, Line #208	✓
B-779	Pg. 134	1928 Moulton
	Line for Paul Hunt.	✓



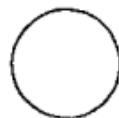
Almont St.

- B-774 Pg. 123 1926 Burroughs
2 C.B. marked on curb. ✓
- B-756 Pg. 94-95 1924
Blume Hill Av.-Dyer Av. Stked for Cons't. ✓
- B-740 Pg. 44 1920 J.H.B.
Near Alabama St. C.B. & Line ✓



Almont St.

- B-664 Pg. 41 1913 Semple
Blue Hill Av. end Line notes ✓
- B-643 Pg. 68 1911 Semple ✓
S.W. cor. Walk Hill St. Line for lawn
- B-643 Pg. 132 1911 Semple ✓
Line for curb.

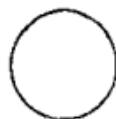


Almont St.

- B-639 Pg. 47 1911 Semple
S.W. cor. Walk H. St. Line for Pav. Dept ✓
- B-634 Pg. 150 1910 Semple
Fr. Walk Hill St. Line for filling ✓
- B-620 Pg. 63 1909 Semple ✓
S.W. cor. Blue H. Av. line for curb circ 18

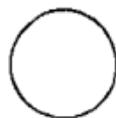
Almont St.

- B-615 Pg. 64-66 1909 H.J.H.B.
Blue H. Av. to Walk H. St. Line for fill ✓
- B-613 Pg. 112 1908 Semple
S.W. cor. Blue H. Av. Line for building ✓
- B-603 Pg. 59 1907 Semple
At Prairie St. Line for Sewer Dept. ✓



Almont St.

- B-587 Pg. 71-128,129 1906 Semple
W. of Blue H. Av. Line for Sewer Dept. ✓
- B-547 Pg: 24 1902 Semple
Cor. Blue H. Av. Loc. for Engineers. ✓



B-1167

ALMONT ST. - DOR.

16 4 35

Sur. to reestablish Base Line

Blue Hill Ave. to Walk Hill St.

1969



B-1286

106-125

ALMONT ST. DOR.

WALK HILL ST. - BLUE HILL AVE.

POINTS FOR CONSTRUCTION

JUNE 1977

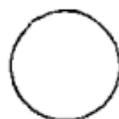
Alms House Lot

CC Pg. 76-79 1870 Baxter ✓

Hancock St. Survey

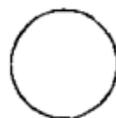
XXXVIII Pg. 134-137 1871 Lemon ✓

Hancock St. Survey of rear line



Alpha Road

- B-620 Pg. 93-94 1909 Semple
Meas. of buildings
- B-615 Pg. 104-5, 149-150 1909 Semple
Nos. 18&22 Line for curb & stked out for
engineers
- B-609 Pg. 100 1908 Semple
Nr. Waldeck St. Line on R. Gardner Est.

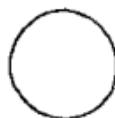


Alpha Road

B-552 Pg. 114

1903 Semple ✓

S. of Park St. Line for Water Dept.



ALPHA ED.

DOE.

WADECK ST. - PARK ST.

1971

Book 1193

Pages 74-87

F. McH.

ALPHA RD - DOR.

B-1186
148

Pts. for Const.

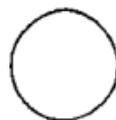
June 1973

Alpine Way

B-836 Pg. 20-23

1933 J.H.B. ✓

Line for fence at Tennis Ct. at Grampian
Way



153

72

Alston St

baseline — Melville to
Centre



Alteresko Avenue

B-835 Pg. 13-36-41

1933 Hannan

Survey for Laying out



Althea St.

B-702 Pg. 1.

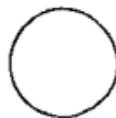
1916 Semple

Centre to Whiton St. Line

B 855 Pg 92 Cor Center St. Line at Cor 1936

780 CENTRE to Whitten Line

112-117



Althea St.

B-822 Pg. 19 1931

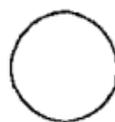
Pts. for Const. from Centre to Whitten St

B-812 Pg. 71 1930

Catch Basins

B-740 Pg. 59 1920 J.H.B.

Cor. Whitten St. Line points.



~~ALVIN TER (DOR)~~

POINTS FOR CONSTRUCTION

9-5-78 GEB

BK 1306 90/41

SURVEY FOR LAYOUT BK 1300/28-36

BK 1300 28/36

American Legion Hwy

B 988 - 136

line for C.B.

C.B.

Ames St
Westview St to end
Reconstruction Survey
Book 1469
Date May 14, 2008
Name Phil Costa

Dor

Pages 38-57

AMES ST. - DOR

B-1140

42969

Sur. & Profile for L.O.

1967

()

AMES ST - DOR.

Stratton St. To D.E.

Sur. for L.O. + Profile

B-1140

42 +

69

Feb. 1968

Ames St., Dor.

1959

Layout from Westview approx. 1010 ft.
easterly. B-974 pg. 110



113

Angell St.

2-3

line for contour plan

7

58-59

HOUSES

159

84

Bluehill to Canterbury



ANGELL St. Dor.

American Legion Hwy to Blue Hill Ave.

Reconstruction Survey

BK 1457

PG. 132-143

o ~ ~ ~

Annabel St.

B-479 Pg. 149

1898 Semple

(Allbright Ct.) Eng. Ho. & Lot stked out.

16 Survey Pg. 21-22



Annabel St.

- B-632 Pg. 84 1914 Moulton
S.W. cor. Summer St. Line for building ✓
- B-491 Pg. 28-51 1898 Semple
(Allbright Ct.) Eng. House & lot stked ✓ out
- B-479 Pg. 103 ~ 21-22 1898 Semple
(Allbright Ct.) S. side Survey for add. to
Eng. House-Lot. ✓
- 9

Annapolis St.

Dor

B-914-60-61 Summer St. to Bakersfield St.

Points for construction

4/21/52



Annapolis St.

B-836 Pg. 30-33 1933 J.H.B. ✓

Bakersfield-Summer Survey of-

B-708 Pg. 79 T.J.McC. ✓

Survey for laying out.

~~Annapolis St., Der.~~

~~1953-54~~

Bk. 926

pp. 6

Stone Bounds

A. Brickley

Annunciation Rd. Dor.

Bk. 1203

Pg. 8-9, 14-15

Oct. 71

Survey for:

Proposed Recreation Bldg. for
Public Facilities Dept.



SB 1458

ARBELLA ROAD (DOR.) —

GAVILLAN BLVD TO END

SURVEY FOR LAYOUT

P 134, 135, 138

^R
A
BORCREST TERRACE DOR

B-932 pg. 68-69 (SURVEY)



ARBORCREST TER.

DOR.

GLADSIDE AVE. - RIDGEVIEW AVE. ..

PTS. For Const. BOOK 1094
122-125

STONE BOUND DRILLED B 1094
122-125



Arbella Rd Dur

1460

2-18

Gallivan Blvd - END
Layout / Profile



BK 1001

Arbella Rd

Det.

Pg 144/157

Profile



BK 1005 ARBÉLLA RD. DOR

P 48-49 Additions

F 50-61 Layout

()

1936

B-853 ARBROTH ST^s Laban Pratt Rd.

38-47 Survey of E.L.M.

B-869 = 3-5 Catch basins staked J.H.B.
58 Points for Court. ..



Arbutus St.

B-632 Pg. 87-64

1915 Moulton

Blue H. Av. to Ashton St. Loc. of line ✓



Arbutus St.

- B-740 Pg: 32-35 J.H.B.
Catch Basins & Pts. for construction ✓
- B-727 Pg. 23 1918 J.H.B.
Cor. Irms St. Cors. staked out. ✓
- B-693 Pg. 58 1915 J.H.B.
Cors. of Blue Hill Av. located ✓



167-133

Arbutus

~~Albustus~~ St.

Dor

Survey Grade

B 743 - 2

L. O.



1933

Arcadia Place (Taylor Terrace)

B-790 Pg. 4-5

1928 J.H.B.

Charles St. Footway Survey etc. ✓



ARCADIA PK DOR.

DITSON TO ARCADIA

RECONSTRUCTION SURVEY

BK 1451 PG 85-89

MARCH 14, 2000

TONY CHIARELLI JR.

ARCADIA PARK

DOR.

DITSON ST. - ARCADIA ST.

Points for Stone Bounds 1973

Book 1213

Pages 124-125

F. McH.

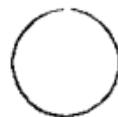
Arcadia Park

B-639 Pg. 23 1911 Semple

S. side Lot staked out. ✓

B-603 Pg. 83 1907 Semple

Line for engineers. ✓



B-779 Arcadia St. Arcadia Pl. & Arcadia Ter.
24-25 Line run to locati. Moulton Aug. 23/26
B-855 Sept 17/26
54- At Toledo Ter. Notes of Line etc

Arcadia St.

- B-779 Pg. 24-25 1926 Moulton ✓
Arcadia Pl. and Arcadia Ter. Line run Loc.
- B-756 Pg. 109 1924 J.H.B. ✓
Catch Basin marked on curb.
- B-748 Pg. 4 1921 J.H.B. ✓
S.W. Cor. Adams St. corner located

Arcadia St.

- B-632 Pg. 97 1917 Moulton
W. side Adams to Montello ✓
- B-613 Pg. 50-51 1908 Semple
Add to city building staked out. ✓
- B-603 Pg. 100 1907 Semple
City lot. Line for building ✓
- 

Arcadia St.

- B-594 Pg. 126 1906 Semple
Cor. Corwin St. Line for Catch Basin ✓
- B-547 Pg. 52-53&68 1902 Semple
Adams to Draper St Line for curb. ✓
- B 532 (Levels) Pg. ~~532-554~~ 53-54 1882 Baxter ✓
Cor. Adams St. Mon'ts set for Take Stan.

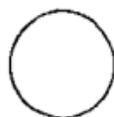
Arcadia St.

Levels	Pg. 532-31	1881 Baxter
	Cor. Draper St.	Line for catch basin ✓
B-531	Pg. 54	1901 Semple
	No. 14.	Line for curb on E. side ✓
B-506	Pg. 71	1899 Semple
	S. side Nr. Draper St.	Line for bldg. ✓



Arcadia St.

- | | | | |
|-------|----------------------|-------------------|---|
| B-463 | Pg. 53 | 1897 Semple | |
| | Cor. Montello St. | Line for building | ✓ |
| B-424 | Pg. 109 | 1894 Semple | |
| | Cor of Carwin St. | Rloc. of spikes | ✓ |
| CCC43 | Pg. 57 | 1890 Munroe | |
| | S.W. cor. Draper St. | Line staked out. | ✓ |



Arcadia St.

CCC20 Pg. 100

Munroe 1890

Cor. Drape4 St. Line for P.v. Dept.

CCC19 Pg. 4

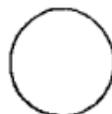
Moulton 1888

Sly. side Meas. of new building

CCLXXLL Pg. 117

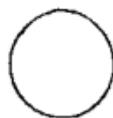
Semple 1886

Meas. of houses.



Arcadia St.

- CCXLV Pg. 92-93 1874 Brown
Survey of estate lines. ✓
- CCIV Pg. 33-36 1871 Metcalf ✓
Formerly Auburn St. Survey (copied notes.)
- CCIV Pg. 108-109 1873 Baxter ✓
Offsets to determine line



Arcadia St.

CCLV Pg. 136-137

1874 Baxter ✓

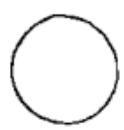
Cor. Adams St. City lot Bldgs. Stked out

CXCVII Pg. 131-133

1871 Metcalf ✓

Formerly Auburn St. Survey

~~REDACTED SECTION~~



146 2 Arcadia St.

Sur. Draper to Branch.

113 122 Adams to Draper 2' line

132 50 base line meas.



Arcadia Ter

Dor

Arcadia St. to end

Reconstruction Survey

Book 1466

Pages 130-131

Date Oct 22, 2007

Name Phil Costa



Arcadia Terrace

B-767 Pg. 12 1925 Moulton

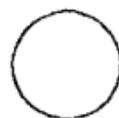
And Arcadia Pl. N'y line of Sch. lot
staked. ✓

B-782 Pg. 30-31 1926 J.H.B. ✓

Pts. for const. & Catch Basins.

B-687 Pg. 129 1915 Semple ✓

Line for catch-basins.



146

11

Arcadia Ter

survey loc. prop. lines.



ARCADIA TER. (DOR) -

SB 1436

ARCADIA ST TO END

RECONSTRUCTION SURVEY .

P 14-15

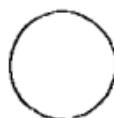


Arcade St. (now Corwin St.)

CCXLV Pg. 94-95

1874 Brown

Survey of estate lines. ✓



Argyle St.

- CCC44 Pg. 64-65 1891 Munroe
Survey of R.R. Location at Ashmont ✓
- CCC43 Pg. 105 1890 Moulton ✓
Nr. Dor. Av. Meas. of buildings.
- CCC18 Pg. 138-151 1889 Semple ✓
Offsets to line & line for wall

Argyle St.

CCXLV Pg. 53

1874 Brown ✓

Nr. Dor. Av. Offsets

CCIV Pg. 120

1873 Baxter ✓

Loc. of H.W. Wilson's stakes



Argyle St.

B-552 Pg. 132 1903 Semple

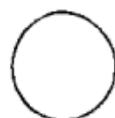
Jct. Talbot Av. Line for curb. ✓

CCC80 Pg. 142-144 1894 Semple ✓

Cor. Talbot Av. Cors. staked out. ✓

CCC44 Pg. 54-55 1891 Munroe ✓

Survey of Talbot Av. Ext.



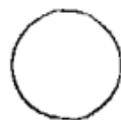
Argyle St.

B-740 Pg. 93 1921 J.H.B. ✓
Cor. New St. line notes for L. Courtt.

B-687 Pg. 104 1915 Semple ✓
Line for curb. No. 7

B-626 Pg. 144 1910 Semple ✓
Cor. Welles Av. Line for catch basins

B-869 = 131 *Line notes near Welles Ave.* 1938



143 70 Argyle St.

Wells Ave to Dorchester Ave



Argyle St

Dr

Welles Ave to Talbot Ave

Reconstruction Survey

Book 1465

Pages

64-71

Date Sept 27, 2006

Name Phil Costa

()

BOOK 1454

ARIAN ST

DO R.

a. COLUMBIA RD TO DAVERN ST

RECONSTRUCTION SURVEY P 16-23

2-20-2001
4-19-2001

b. X-SECTIONS

P 26-25

2-21-2001

c. BENCHMARKS

P 36



ARION ST

DOR

DAVERN TO COLUMBIA RD
REPLACE I.T. FOR FUTURE
WIDENINGS

NB 1260 pg 118-123

2/76 G BARNES

ARION ST

DOR.

DAVERN ST TO ARION ST

RECONSTRUCTION SURVEY

BK 1449 PG 130 - 137

AUG. 22, 2000 (1/2)

AUG 24, 25

SEPT 14

R. QUIGG

J. GAMBINO

R. CHIARELLO



SMH - 1

BWW - 2

RDRY IN

POOR CONDITION

Arion St.

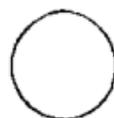
B-836 Pg. 64-65

1933 J.H.B. ✓

Fr. Columbia Rd. Pts. for Const.

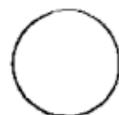
B-818 Pg. 92-93

Survey ✓



Armandine St.

- B-756 Pg. 136-142 1924
Entrance to Sch. Lot. Staked out ✓
- B-740 Pg. 114 1921 J.H.B. ✓
Line for Harvard College land.
- B-664 Pg. 43-44 1913 Semple ✓
Line for curb No. 26



Armandine St.

B-639 Pg. 93 1911 Semple

Line for curb. No. 78 ✓

B-639 Pg. 122 1911 Semple

Line for curb. No. 67 ✓

B-626 Pg. 127 1910 Semple

Line for edgestone No. 123 ✓



Armandine St.

B-613 Pg; 125 1908 Semple

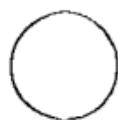
Line for edgestone No. 6

B-609 Pg. 66 1908 Semple

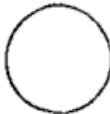
Line for edgestone No. 6

B-578 Pg. 37 1905 Semple

N.W. Cor. Wash. St. Line for building

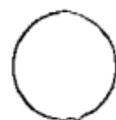


Armandine St.

- B-567 Pg. 24,25 1904 Semple ✓
Nr. Wash. St. Line for Sewer Dept.
- B-562 Pg. 33&42 1904 Semple ✓
Line for edgestone No. 41
- B-452 Pg. 46-47 1896 Semple ✓
Nr. Wash. St. Line for edgestone No. 43-55
- 

Armandine St.

B-452	Pg. 53	1896 Semple	
	Line for edgestone	Nos, 103-105	✓
B-435	Pg. 146	1896 Semple	
	Line for edgestone		✓
CCC78	Pg. 71	1893 Semple	
	Milton Av. to Wash St.	Line for	✓
		clverts.	

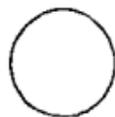


Armandine St.

CCC17 Pg. 124-127

1888 Semple

Survey for laying out. ✓



7 $\frac{92}{97}$

Armandine St.

houses

139

102

baseline survey

148

15

loc. houses per B. of S. St.



B-855

ARUNDEL Park

JHB.

102-105

Survey for Laying out



Arundel St.

B-756 Pg. 105-107

1924 J.H.B.

Elm Av.-Beaumont St. Survey of Laying out



Ervale Rd. (formerly Harvard Rd.) Dor.

Survey

839
136-141

1934



B-920

88

Arvale Rd. Dor.

Stone bounds set

(2)

Arvale Rd., Dor.

B 933

p 26

Pts. for Const.

ASHBURTON PL. DOR. BK 957

Survey

P.P. 80-88

7

ASHLAND ST.

B-932 Pg. 2-3 (SURVEY)

B-932 Pg. 70-72 EXT'N. (Pt. Constr.)



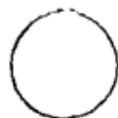
Ashland St.

B-654	Pg. 17	1912 Semple	
	Ext. to Beach St.	L. for const.	✓
B-654	Pg. 102	1912 Semple	
	N.E. cor. Park St.	L. for David Gillespie	✓
B-609	Pg. 27	1908 Semple	
	Cor. Mill St.	Line for Engrs.	✓



Ashland St.

- B-609 Pg. 89 1908 Semple
N.E. Cor. Mill St. L. for edgestone. ✓
- B-604 Pg. 38 1907 Semple
Nos. 12 & 18 Line for curb. ✓
- B-604 Pg. 111 1907 Semple ✓
Mill St. to Blanche St. L. for Engrs.



Ashland St.

B-594 Pg. 127 1906 Semple

Cor. Mill St. Line for edgestone. ✓

B-583 Pg. 88-89 1905 Semple

Elm to Mill St. Loc. of fences. ✓

B-578 Pg. 66 1905 Semple

Cor. Elm St. Survey of lot. ✓



Ashland St.

- B-511 Pg. 34-35 1899 Semple
Harrison Sq. Line for edgestone. ✓
- B-434 Pg. 142 1895 Semple
Nr. Mill St. Line for building. ✓
- CCCLXXI Pg. 119 1884 Semple
Mill to ~~Capen~~ St. Survey for lay. out. ✓
Everdean



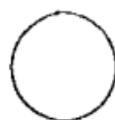
Ashland St.

CCXLIX Pg. 124-126 1877 Harris

Offsets to determine line. ✓

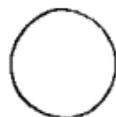
CCXLIX Pg. 112-113 1876 Harris

Nr. Mill St. Meas. of lot lines. ✓



Ashland St.

CCV11	Pg. 23-25	1870 Lucas
	Harrison Sq. Survey &	Loc. of bldgs. ✓
CC11	Pg. 83	1870 Henck
	Harrison Sq. Survey.	✓



Ashmont Circle *Now HURON CIRCLE*

B-847 Pg. 74-86

1935 J.H.B.

Survey for Laying Out.



Ashmont Ct Der.

B. 918

49

Pts. for const.

9

Ashmont Ct., Dor.

1953-54

Bk. 926

pp.2

Stone Bounds

A. Brickley

BK

1028

ASHMONT ST DAR

Pg 38-39

MARKING LINE

JJC

C

ASHEBORO VT 57.

Dec.

23-26

Pt. for const. Farnes to Kimball St.

1013 / 22-26

r }

y

ASHMONT ST.

DOA

Tying in. O.B.'s

Bk 1010/

112-115, 152-3



ASHMONT ST. DOR. BK. 957

Mark Line

T.P. 124-129

C

1938

J.H.B.

B-869

ASHMONT ST.

20-24

Adams to Gistine Sts. Line notes

46

At #424 Line marked to locate tree

102-105

Neponset Ave. to #581 Line.

B-880: 28 At Burgoyne St. Line etc. 1944

B 379-116 Ashmont PK

B 842 Ashmont PK



834 Ashmont St. Adanac St.
84-86 to Adams St.
Points for Construction
B-855 Aug. 2, 1934
4 At Humes Rd. notes etc. line
102-105 At Arundel Pk. " " "
110-113 At Adanac Ave. " " "
33 Bound tied in, near Ocean St. ✓



Ashmont St.

B-847 Pg. 1 J/H.B. 1934 ✓

Bound Tied in near Ocean St.

B-836 Pg. 126-128 J.H.B. 1934

Near Wash. St. & Parker Ter. C. Basins marked ✓

On curb. ^{and} ARUNDEL PK. " "

B 836 Pg 128

Mont tied in Cor Alban St ✓

B 855 - 33

" " " " " "



Ashmont St.

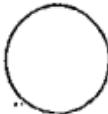
- 834 Pg. 84-86 1934 E.L.M. ✓
Adanac to Adams Sts. Pts. for Const.
- 834 Pg. 88 1934
Stonebound tied in. at ALBANY ST
- 834 Pg. 89 1934
At Ocean St. Stonebound tied up ✓

Ashmont St.

- B-836 Pg. 128 1934 J.H.B. ✓
Ment. tied in cor. Alban St.
- B-800 Pg. 22 1929 J.H.B. ✓
Line at St. Anne's Church.
- B-790 Pg. 101-150 1928 J.H.B. ✓
At. Train St. Offsets etc. to Ck. Line



Ashmont St. (opp. Bruce St.)

- B-782 Pg. 40-41 1926 J.H.B.
Catch Basins. ✓
- B-782 Pg. 40-42 1926 J.H.B.
Adams-Carruth S_ts. Monts tied in. ✓
- B-779 Pg. 42-43 1927 Moulton ✓
S. side Adams to Dor. Av. Pts. for const.
- 

Ashmont St.

- B-779 Pg. 60-61 1927 Moulton
S.E. Cor. Carruth St. Pts. for const. ✓
- B-767 Pg. 136 1925 Moulton
Adams St. S.W. Cor. Line for fence. ✓
- B-767 Pg. 145-146 1925 Moulton
Sl'y side from Nep. Av. Westerly line
for Paving Dept. ✓



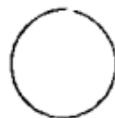
Ashmont St.

B-740 Pg. 6 C. Basin marked on Curb. ✓

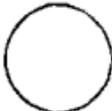
Pg. 10 Nep Ave. to Train St. Pts. for
const. North side.

Pg. 65 Adams to Train St. Pts. for Const. ✓
north side

1920 J.H.B.



Ashmont St.

- B-705 Pg. 18 1917 J.H.B.
Line at #586 for steps. ✓
- B-671 Pg. 120 1914 Semple
Nr. Nep. Ave. Line for steps. ✓
- B-664 Pg. 32 1913 Semple
Cor. Florida St. Line for **P!** Makoveskey ✓
- 

Ashmont St.

B-660 Pg. 82 1912 Semple

Nr. Bruce St. Loc. of monts. ✓

B-654 Pg. 76 1912 Semple

At Ocean St. Loc. of monts. ✓

B-654 Pg. 77 1912 Semple

At. Alban St. Loc. of monts. ✓



Ashmont St.

- B-654 Pg. 40-41 1912 Semple
Dor. Ave. to Wash. St. Line for Engrs.
- B-654 Pg. 51 1912 Semple
At Waldorf & Montague Sts. L. for Engrs.
- B-649 Pg. 42 1911 Semple
Dor. Ave. to Hep. Ave. Loc of Monts.

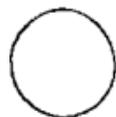
Ashmont St.

- B-643 Pg. 58 1911 Semple ✓
N.S. from Adams St. W. Line for walk.
- B-643 Pg. 126 1911 Semple
No. 208 Line for curb. ✓
- B-639 Pg. 1,117, 161 1911 Semple
Opp. Bruce St. Line for build & Loc. of
Ments.



Ashmont St.

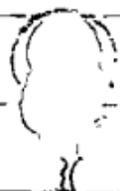
- B-639 Pg. 118 1911 Semple
N.E. Cor. Alban St. Loc. of monts.
- B-639 Pg. 123 1911 Semple
No. 305 Line for curb.
- B-632 Pg. 74 1916 Moulton
#536 Line for walk.



Ashmont St., Dor.

B995

pp106-110 Survey for new Widening line



Ashmont St.

- B-632 Pg. 62 1915 Moulton
S. side East of Adams St. Line of private way Pav. Div. ✓
- B-632 Pg. 73 1916 Moulton
N.W. Cor. Neponset Ave/L. ✓ for edgestone.
- B-626 Pg. 104 1910 Semple
No. 391 Line for fence. ✓



Ashmont St.

- B-620 Pg. 36 1909 Semple
Nr. Neponset Av. Line for steps. ✓
- B-613 Pg. 53 1908 J.H.B.
No. 296 Line for E.W. Ward for granoli
thic. ✓
- B-609 Pg. 102 1908 Semple
Nos. 218&224 Line for edgestone. ✓

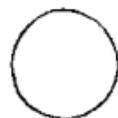


Ashmont St.

B-604 Pg. 143 1907 Semple
Nr. Neponset Av. Line for Mr. Arken.

B-583 Pg. 14 1905 Semple
Nep. Av. end. Survey of encroachments.

B-578 Pg. 136-140 1905 Semple
Adams to Nep. Av. Line for curb.

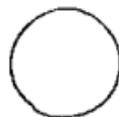


Ashmont St.

- B-578 Pg. 144-145 1905 Semple
Adams to Newhall St. offsets.
- B-567 Pg. 7-10 1904 Semple
Adams to Nep. Av. Line for resurfacing
- B-562 Pg. 81-82 1904 Semple
No. 386 line for gutters.

Ashmont St.

- B-552 Pg. 74 1903 Semple
Cor. Ashmont Park. Line for lawn. ✓
- B-552 Pg. 126 1903 Semple
Cor. Ashmont Park. Loc. of trees. ✓
- B-547 Pg. 101 1902 Semple
At Florida St. Ex. Line for Sewer Dept.



Ashmont St.

Levels Pg. 544-9

1882 Semple

Mr. Dep. Av. Line for filling & for Pav. Dept.

B-537 Pg. 103

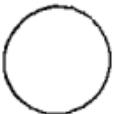
1906 Semple

N. Side at Dep. Av. Loc. of trees.

B-536 Pg. 130

1901 Semple

Mr. Florida St. Ex. Meas. of bldg.



Ashmont St.

- B-531 Pg. 117 1901 Semple ✓
At. Wash. St. Curb corners staked out.
- B-506 Pg. 18-36-39 1899 Semple ✓
At Florida St. Loc. of line
- B-474 Pg. 83 1897 Semple ✓
N.E. cor. Waldorf St. Line for C. Basin



Ashmont St.

B-463 Pg. 108 1897 Semple

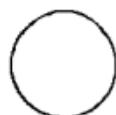
No. 98 Line for edgestones.

B-463 Pg. 151 1897 Semple

Nr. Burt Av. Meas. of building.

B-435 Pg. 84 1896 Semple

E. of Bushnell St. Line located.



Ashmont St.

- B-434 Pg. 63 1895 Semple
Nr. Wash. St. Line for Catch Basins
- B-424 Pg. 71 1894 Semple
N.E. cor. Wash St. Line & Loc. of corner
- B-424 Pg. 106 . 1894 Semple
Nr. Wash. St. Line for Alex Gunn

Ashmont St.

E-424 Pg. 96 1894 Semple

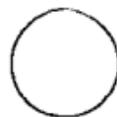
Opp. Carruth St. Line for Paving Dept.

CCC79 Pg. 82-83 1893 Semple

Bushnell to Carruth Sts. Offsets to Loc.
line

CCC79 Pg. 93-94 1893 Semple

S. side bet. Bushnell & Carruth. Line
for fence.



Ashmont St.

CCC46 Pg. 107 1892 Semple

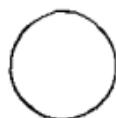
Bet Nep. Av. & Newhall St. L. Pav. Dept

CCC45 Pg. 20 1890 Semple

Train to Fairview St. L. for L. Pratt

CCC45 Pg. 87 1891 Semple

N. side nr. Ocean St. Curve staked out.



Ashmont St.

- CCC43 Pg. 103-105-110 1890 Moulton
Nr. Ocean St. Meas. of buildings.
- CCC43 Pg. 104 1890 Moulton
Nr. Ashmont St. Meas. of buildings. ✓
Ashmont Park
- CCC43 Pg. 33-34 1890 Semple
Bet. Nep. Av. & Train St. L. for F.A.
Noyes. ✓



Ashmont St.

CCC43 Pg. 56 1890 Semple

Bet. Alban & Ocean STs. Curve ^L atked out

CCCL9 Pg. 70 1889 Semple

Dor. Av. N.E. Cor. Ashmont Pk. Survey of lots

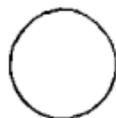
CCC19 Pg. 109-154 1889 Semple

Nr. Ocean st. L. for Mellen & resetting
monts.



Ashmont St.

- CCC19 Pg. 20 1888 Semple
Dor. Av. to Carruth St. ~~Offsets & Line~~
for Bushnell St. ✓
- CCC19 Pg. 40-48 1888-9 Moulton
Dor. Av. to Ocean St. ~~Meas~~ of houses
and steps.



Ashmont St.

CCC18 Pg. 58 ✓ 1888 Semple

Wash. to Ocean St's. Offsets to line

CCC18 Pg. 117-121 1889 Semple

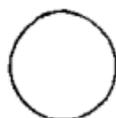
Dor. Av. to Wash St. Survey for reloc. ✓

CCC18 Pg. 103 1888 Semple ✓

Opp. Carruth St. Meas of buildings.

Ashmont St.

- CCLXXII Pg. 12 1885 Greene
Nr. Newhall St. Loc. of slope.
- CCLX Pg. 78-134 1886-7 Semple
Cor. Argyle St. L. of widn'ing, L. of
Argyle St. & for C.F. Kettredge. ✓



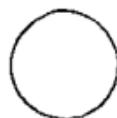
Ashmont St.

- CCLIX Pg. 133-136 1885 Semple
Cor Dor. Av. Line for T.King & L. widn'g
- CCXXXIX Pg. 94 1882 Baxter
Nep. Av. to Train St. B. lines Boutwell
St. Traverse
- CCXXX Pg. 124 1881 Baxter
Dor. Av.-Carruth St. L. for edgestone



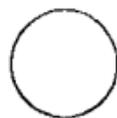
Ashmont St.

- CCXXIX Pg. 59 1880 Semples ✓
Cor. Newhall St. L. for fence.
- CCXXIX Pg. 101 1881 Semples ✓
Dor. Av. to Carruth, Survey of ests. & Bld
- CCXXIX Pg. 110 1881: Semples ✓
Measurement of edge stone



Ashmont St.

- CCXXVII Pg. 24-25 1878 Baxter
Nr. Adams St. Lines used in survey for
widening. ✓
- CCXXVII Pg. 28-29 1879 Baxter
Cor. Adams St. L. for ✓ wall for W. Taylor
- CCXXVI Pg. 8 - 1877 Wadleigh
Newhall Av. Notes of line used in survey
of gravel lots ✓



Ashmont St.

CCXXVI Pg. 12 1877 Wadleigh

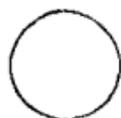
Newhall St. Survey of gravel lots.

CCXXVI Pg. 18 1877 Wadleigh ✓

Newhall Av. Lines of lots run & Monts
set

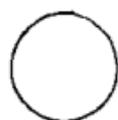
CCXVIII 1874 Baxter

S.W. Cor. Carruth St. Wd'ing stked out. ✓



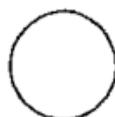
Ashmont St.

- CCXVII Pg. 119 1875 Brown ✓
Cor. Carruth St. Notes of widening
- CCXVII Pg. 152-159 1875 Brown ✓
Nr. Newhall St. Survey of estates.
- CCXVII Pg. 28-29 1874 Brown ✓
Cor. Adams St. Taylor Est. Survey



Ashmont St.

- CCXVII Pg. 82-88 1874 Brown ✓
Adams to Nep Av. Survey to fix line.
- CCXVI Pg. 32-33 1875 Baxter ✓
Wash. to Dor. Av. Survey to fix line
- CCXVI Pg. 88-91 1875 Baxter ✓
Wash. to Dor. Av. Mont's set on line.



Ashmont St.

CCXV Pg. 144-147

1874 Baxter

Carruth St.-Dor. Ave. Survey for Widning.

CCXIII Pg. 24-30

1871 Metcalf

Dor. Av. to Nep. Av. Survey, Copied Notes.

CCXIII Pg. 120-122

1871 Metcalf

Dor. Av. to Wash St. Survey, Copied Note



Ashmont St.

CCXLI Pg. 82

1872 Brown

Cor. Dor. Ave. Measurements.

CCLV Pg. 135

1873 Baxter

Near Dor. Ave. Ely line given for fence.

CCLV Pg. 74

1872 Baxter

Cor. Dor. Av. Meisel's lot Meas. for widening.



Ashmont St.

- CCLV Pg. 110 1873 Baxter
Cor. Dor. Av. A. Meisel's lot. Widening
Staked out. ✓
- CXCV111 Pg. 172-178 1871 Metcalf
Adams to Dor. Av. Survey ✓
- CXCV111 Pg. 185-188 1871 Metcalf
Nep. Av.-Adams St. Survey ✓



Ashmont St.

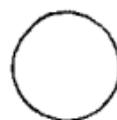
CXCVII Pg. 168-170

1871 Metcalf

Dor. Av. to Wash. St.

Survey

6-11



170 Ashmont St. (continued)

96-99 Adams to Neponset Ave.

B. 743 reloc. SB. at Angle bet.
113 Train and Adams.



167 Ashmont St. (continued)

118-129 Mons.

169 Survey Dor. Ave. to Adams

56-65

169 Loc. Mildram S. Pt.

132

170

90-87

Meas. Bldgs.

148-52

Ashmont St.

Dor. Ave to Ashmont Pk.

66 Houses offsetts Wash to

120 Dor. Ave.

143 Line Wash. to Dor. Ave.

20

6



74

HOUSES

ASHMONT ST.

DOR.

at Neponset Ave Survey Cor.

Widening

7/152. Pgs 924 93. B1K907



148

Ashmont Sta.

77

Loc. Bridge.



848 Ashmont Pk.

44 survey & Pts. for Const.



170 - 86

Ashmont Pk.
Survey



ASHTON ST

DOR.

WOODROW ST TO FRONTENAC ST

RECONSTRUCTION SURVEY

BK 1435 PG. 34-39

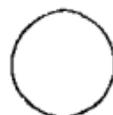
APRIL 13, 14, 15 1994

PHIL COSTA



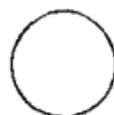
Ashton St.

- B-800 Pg. 78 1929 J.H.B.
N.W. Cor; Woodrow Ave. Monts tied in.
- B-740 Pg. 34 1920 J.H.B. ✓
Cor. Arbutus St. Pts. on 4' line tied in.
- B-654 Pg. 89 WOODROW 1912 J.H.B.
Cors. ~~Lauriat~~ Av. L. for curb corners. ↙



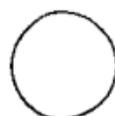
Ashton St.

- B-831 Pg. 110-113 1932 J.H.B.
Fr. Woodrow Av.-Frontenac St. Survey for
laying out.
- B-300 Pg. 24-26 1929 J.H.B.
Fro. Woodrow Ave. to Callender St. ✓
Pts. for construction.



Ashton St.

- B-836 Pg. 44-45 1933 J.H.B. ✓
Woodrow Ave.-Fronenae St. Pts. for Cons
- B-793 Pg. 64 T.J. McC.
Callendar-Woodrow Survey
- B-793 Pg. 120 T.J. McC. ✓
Columbine to Woodrow Ave. Survey for
laying out.



Ashton St.

B-632 Pg. 87

1917 Moulton .

W. side Callender to Arbutus St.
Line.



143

Aspinwall Rd.

120

Gen. line at Wash.

139

Int. with Talbot Ave.

137

59

Loc. mon. Talbot Ave.

136

148

20-4

Houses



B-860 ASPINWALL RD 1938

96- Line tested. Wash. St. to Talbot Ave. 1/14/38

B-880: 111. Line notes. Whitfield to Wash. St. 1941



Aspinwall Road.

- B-603 Pg. 114-118 1907 Semple ✓
Line for Engrs. for Dr. Sibley.
- B-594 Pg. 105-107 1906 Semple
Line for Engineers. (*Northern Ave*) ✓
- B-455 Pg. 21-25 1896 Semple
Wash. to Talbot Av. Survey for laying O.



Assabet St.

- B-836 Pg. 82-83 1933 J.H.B.
Train St.-Mep. Av.C.B. & Pts. for Const.
- B-829 Pg. 2-20
Survey for laying out
Pg. 18-20
Pts. for construction.



Assabet St.

- B-829 Pg. 2,13,18,20, W.E. Hannan
Survey for Laying Out.
- B-829 Pg. 18-21 W.E. Hannan
Pts. for construction.
- B-649 Pg. 94 1912 Semple
S.E. Cor. Train St. Line for curb.



Assabet St.

- B-615 Pg. 45 1909 Semple
Nep. Ave. Line for curb corners.
- B-525 Pg. 31 1900 Semple
Agawam Sts. at Nep. Av. Cors. located for
Sewer Dept.
- B-516 See after B-615



ATHELWOLD ST-DOR.

B-1224

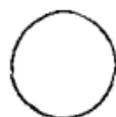
6

Pts for stone bounds

Apr. 1973

Athelwold St.

- B-774 Pg. 36-37 1925 J.H.B.
School St. Side line cut on School lot.
- B-705 Pg. 146-148 1917 J.H.B.
Line for school lot.
- B-660 Pg. 36 1912 Semple
S. side Merlin-Thane Sts. L. for curb.



Athelwold St.

B-654 Pg. 26 1912 Semple ✓

Spencer to Thane S⁺s. L. for curb.

B-643 Pg. 25 1911 Semple ✓

Millet to Kilton S⁺s. L. for resetting
curb.

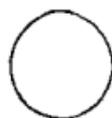
B-639 Pg. 153 1911 Semple ✓

Bet. Spencer & Millet S⁺s. Line.



Athelwold St.

- B-609 Pg. 129 1908 Semples
No. 24 Line for edgestone. ✓
- B-603 Pg. 70 1907 Semples
Line notes. ✓
- B-578 Pg. 7 1905 Semples
School St.-Thane St. L. for Sen. Ho. Cor. ✓



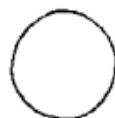
Athelwold St.

- B-542 Pg. 90 1902 Semple
Cor. Thane St. L. for edgestone.
- B-516 Pg. 106 1903 Moulton
Harvard, Park & Vicinity, Survey to check
block distances.
- B-500 Pg. 64 1899 Semple
Merlin to Spencer. Survey for line.



Athelwold St.

- B-474 Pg. 32 1897 Semple
Cor. School St. Lines. for fence on
School Lot.
- B-463 Pg. 10-12 1897 Semple
Line for catch-basins.



Athelwold St.

B-463 Pg. 51 1897 Semple

Line for Sarah O. Babcock ✓

B-463 Pg. 42 1897 Semple

Survey for addition to School Lot. ✓



82

Athelwold St.

34-38

Thane to School



Atherstone St.

B-500 Pg. 62 1899 Semple .

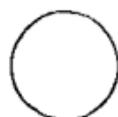
Bailey-Fuller STs. L. for catch basins.

B-500 Pg. 105 1899 Semple

Bailey-Fuller St. L. for engineers.

B-479 Pg. 5-4 1897 W. Austin

Fuller to Bailey Sts. Survey for Lay. Out



7

Atherstone

128

Loc. houses

143

1' Line

138



Atherton School

- CCXXIV Pg. 154 1877 Baxter
Old Lot. Sold by City to Mr. Dillon
Located and staked out.
- CCXVII Pg. 117 1875 Brown
Columbia St. Survey ✓



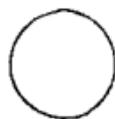
Atherton School Lot.

- CCLV Pg. 57 1872 Baxter
Columbia St. Meas. & lot staked out. ✓
- CCLV Pg. 60 1872 Baxter
Columbia St. Building staked out. ✓
- CC Pg. 11-85 1870 ~~Baxter~~
Columbia St. Survey. ✓



Auckland St.

- B-793 Pg. 13 T.J. McC.
Bay-Dor. Ave. Plan for laying out. ✓
- B-790 Pg. 110-111 1928 J.H.B.
S. of Bay St. Catch Bas. staked out. ✓
- B-782 Pg. 24-25 1926 J.H.B.
Elton St. Line. ✓



Auckland St.

- B-705 Pg. 24-36 1917 J.H.B.
Belfort St. to Gavin H. Av. Line
- B-649 Pg. 129 1912 Semple
No. 84 Line for curb.
- B-643 Pg. 87 1911 Semple
W. side Belfort-St. Williams St. L. for
curb.



Auckland St.

- B-643 Pg. 139 1911 Semple
Nos. 8-10 Line for curb. ✓
- B-643 Pg. 100 1911 Semple
Cor. St. Williams St. L. for catch basin ✓
- B-639 Pg. 115 1911 Semple
Belfort & St. Williams St. L. for church. ✓



Auckland St.

B-620 Pg. 97 1909 Semple
Savin Hill Av. to Bay St. L. for Engnrs.

B-604 Pg. 124 1907 Semple
S.E. Cor. Belfort St. D. for Catch-basin

B-583 Pg. 38 1905 Semple
Savin H. Av. to Bay St. L. for C.R. Clapp



Auckland St.

Levels Pg. 29-31 1884 Semple

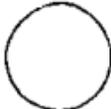
B-580 Cor. Savin H. Av. Sch. House & Lot Staked
out.

B-567 Pg. 42 1904 Semple

Nr. Bay St. Line for catch basin

B-567 Pg. 126-127 1904 Semple

No. 92. Line for edgestone.



Auckland St.

- B-562 Pg. 46 1903 Sempole
Cor. Elton St. Line for catch Basin.
- B-562 Pg. 136 1904 Sempole
No. 85. Line for edgestone.
- B-552 Pg. 94 1903 Sempole
At. Elton St. Line for edgestone. ✓



Auckland St.

- B-547 Pg. 125 1902 Semple
Elton to Savin Hl Av. Line for curb.
- B-525 Pg. 106 1900 Semple
N.E. Cor. Elton St. L. for Boyd & Berry.
- B-460 Pg. 77 Levels 1873 Lucas
Meas. on stakes.



Auckland St.

- B-435 Pg. 126 1896 Semple
E. Side bet. Elton & Belfort, L. for walk
- B-424 Pg. 153 1895 Farvey
S.E. Cor. Savin H. Ave. Line for building
- CCC43 Pg. 122-123-128 1890 Semple
Savin H. Ave. to Bay St. Survey for lay.
out



Auckland St.

- CCC20 Pg. 148-149 1890 Munroe
Savin H. Av. to Belfort St. Survey for
laying out.
- CCLXXII Pg. 32 1885 Semple
Ext. Cor. Savin H. Av. Curb Corners.
- CCLX Pg. 124 1887 Semple
Ext. cor. Savin H. Av. L. for J. Bass



Auckland St.

- CCXLIX Pg. 61-62 1876 Harris
Belfort St. to Savin H. Av. Survey for
laying out. ✓
- CCXLV. Pg. 8-10 1873 Brown
Measurement On. ✓



167

Auckland St.

158

line Elton to Savin Hill Ave.



AUCKLAND ST DOE

POINTS FOR CONST.

BK 1230 PG 103-120

JJC jr

6

AUCKLAND ST. DOR.

SCHOOL LOT @ SAVIN HILL AVE.

1377
2-3

0

AURIGA ST (DOR.)

GARNER RD. to END

B- $\frac{924}{76}$

SURVEY

5-18-20/1954

A.A. MINICHIELLO



B-880

AURIGA ST. (For'y Ainsley St.) 1941

40

Points for Construction

J.H.B.

~~Auriga St. Ext., Dor.~~

~~1953-54~~

Bk. 924

pp. 76-81

Survey

A. Minichiello

Pts. for Comst.

pp. 84-5

B-920

82

Auriga St. Ext.

Dor.

Stone bounds set

()

Austin St. (DeWolf St.)

CCXXV Pg. 144

1878 Baxter ✓

Survey for laying out.



75

Austin St.

29-47

Harvard to Canterbury Loc. walls.

105 {
96
98
103

159

Line for St. North Side

130

159

113

⊕ Survey



B 673

Aron Pl.

2-5

C. prop. Meas. for Assess



49

Aron Dale P.

120

Houses

59

Sur. + proplines

104



B-1254
36-45

AVONDALE ST-DOR.

L-7417
Pts for Const.

OCT. 1975
A.J.B.

Avondale St. Dorchester

B. 911-152 Line bet. Richmond & Mother Julia Rd.
(Brickley,.....1953)

Avondale St.

B-831 Pg. 116-121

1932 J.H.B.

Survey for laying out

Richmond to St. Gregory Sts. ✓

B-869 = 116-121 Points for Const.

J.H.B.
1939

